
# Rapid Response Plan and Procedures for Responding to Aquatic Invasive Species in Pennsylvania



Sarah Whitney Pennsylvania Sea Grant



#### Acknowledgements



- Sara Stahlman, Pennsylvania Sea Grant
- Leo Donovall, PISC Council Coordinator
- Jim Grazio, Pennsylvania Department of Environmental Protection
- Bob Morgan, Pennsylvania Fish and Boat Commission





#### Purpose of the plan

 A tool to help agencies work together to respond to new AIS infestations



Outlines steps to follow during

the response



#### Development of the plan...

2008

• Began development

2009

Workshop for agency staff

2010

- · Mock exercises and field testing
  - Round goby in Fairview gravel pits

2013

- Mock exercises and field testing
  - Didymo
  - New Zealand Mudsnail

2014

Plan approved by PISC

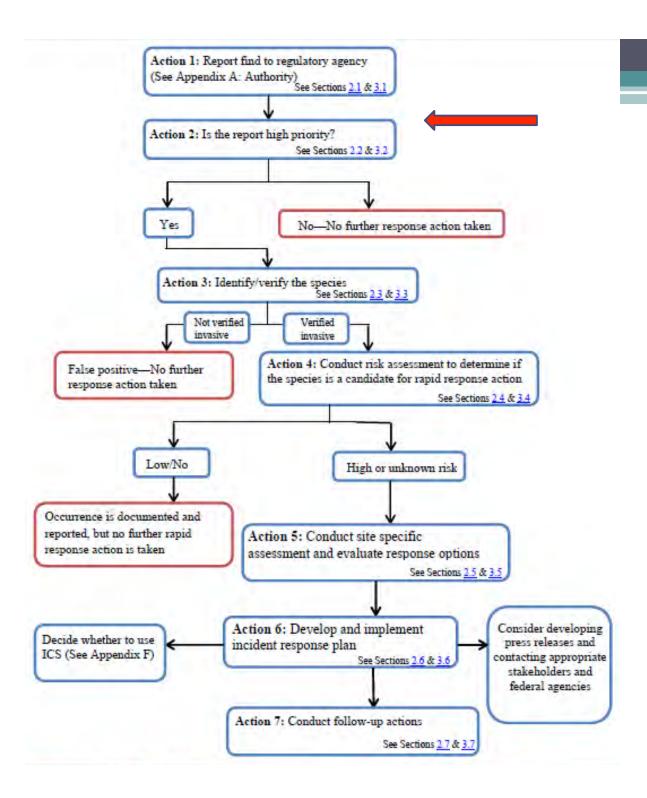
#### The plan is in use!

- Asian carp discovery in Washington County
- Water chestnut in Chester County
- Round gobies in Erie County
- This is a working document!



#### Plan Layout - Three Sections

- Section 1 Flow Chart
- Section 2 Checklist of Action Steps
- Section 3 Supplemental/detailed information needed to support the action steps



# Section 1: Flow Chart

#### Section 2 - Checklist of Actions

Action 1:
Report
suspected AIS to
AIS coordinator
completed

Action 2:

Is the

report
high priority?

completed

Action 3: Identify/verify the species completed

Seven action steps total

#### Section 3 - Details of RR Plan

- Describes details about what should be included at each step
- Example: Detection
  - Contact information
  - GPS coordinates
  - Clear, high resolution digital pictures
  - Notes about location and habitat
- Resources/references



Jim Grazio, DEP: Round gobies found at Lake LeBoeuf

# Action 1: Report suspected AIS to AIS coordinator



- Reports may come from a wide variety of sources
  - General public
  - Partner organizations
  - State agencies
- Report should go to the PISC coordinator
  - Call 717-772-5225
  - E-mail: <u>Idonovall@pa.gov</u>
  - AIS report form

#### When Taking Pictures

- Left side photos
- Good contrast background
- Something for scale
- Distinguishing characteristics



Authority:
Agency
contact
information
based on taxa
or location

| TAXA  | JURISDICTIONAL<br>AGENCY  | AGENCY CONTACT   |  |
|---|---|--|--|
| State noxious aquatic<br>weeds <sup>1</sup> and Federal<br>noxious aquatic weeds  | Pennsylvania Department<br>of Agriculture (PDA)                               | Leo Donovall<br>Invasive Species<br>Council Coordinator    |  |
| Other non-regulated obligate aquatic plants, amphibians, reptiles, mollusks, crustaceans, and fish  | Pennsylvania Fish and Boat<br>Commission (PFBC)  Bob Morgan<br>Lead AIS Ecolo |  |  |
| Other invertebrates   | PDA (terrestrial)   | Leo Donovall   |  |
|   | PFBC (aquatic)  | Bob Morgan   |  |
| Mammals   | Pennsylvania Game<br>Commission (PGC)   | H. Eric Miller<br>Bureau of Wildlife<br>Habitat Management |  |
| Pathogens <sup>3</sup>  | PFBC  | Bob Morgan   |  |
| 100 A | PDA Leo Donovall  |  |  |
|   | Pennsylvania Department<br>of Health (PDH)                                    | Dr. James Rankin Jr.<br>Secretary of Health                |  |
| AIS on State Park<br>Lands  | Department of<br>Conservation and Natural<br>Resources (DCNR)                 | Fawn Kearns<br>PA Bureau of State<br>Parks                 |  |
| Permitting  | Pennsylvania Department<br>of Environmental<br>Protection (DEP)               | Jim Grazio<br>Great Lakes Biologist                        |  |

#### Action 2:

Is the report high priority?


☐ completed



#### Why would a report be "low priority"?

- Species is already known in the area
- Species won't survive
   PA climate
- Other reports of higher priority at same location





Round gobies in French Creek: HIGH

PRIORITY

- LeBoeuf Creek is connected to biologically diverse French Creek
- Flows SW from Chautauqua County, NY to Allegheny River in Franklin
- 27 of 65 species of freshwater mussels
  - 13 are PA state threatened 4 are federally endangered
- More than 80 fish species
  - 19 state listed as threatened, endangered, or candidate status



"One of America's Last Great Places"-The Nature Conservancy



Action 3:

Identify/verify the species

☐ completed



#### Collecting a specimen

- May need to consult outside sources and collect a specimen...
  - Gather and document information accurately
  - Keep the specimen secure to avoid spreading
  - Note that it is ILLEGAL to possess or transport certain live AIS
  - Appendix C





#### Shipping Specimens

#### Vascular plants:

 Place in a Ziploc bag with water and newspaper packing

#### Invertebrates:

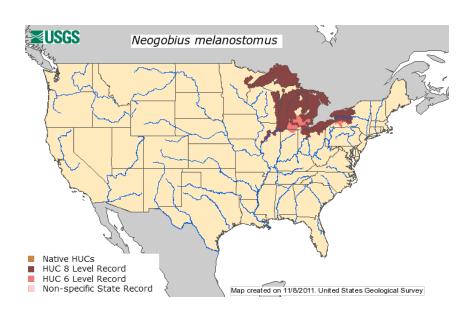
 Package securely in a small box with plenty of packing material to ensure jars or bags are not broken.



#### Vertebrates

 Work with USPS and recipient due to restrictions on shipping formalin and dry ice





- Once verified, agency will report the occurrence internally and with:
  - Partner organizations
  - Federal contacts
  - State parks
  - Mapping initiatives:
    - iMAP invasive
    - USGS NAS
    - EDDmaps

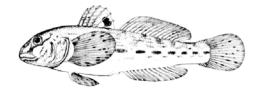
#### Action 4:

Conduct risk
assessment to
determine if the
species is a
candidate for
rapid response
action

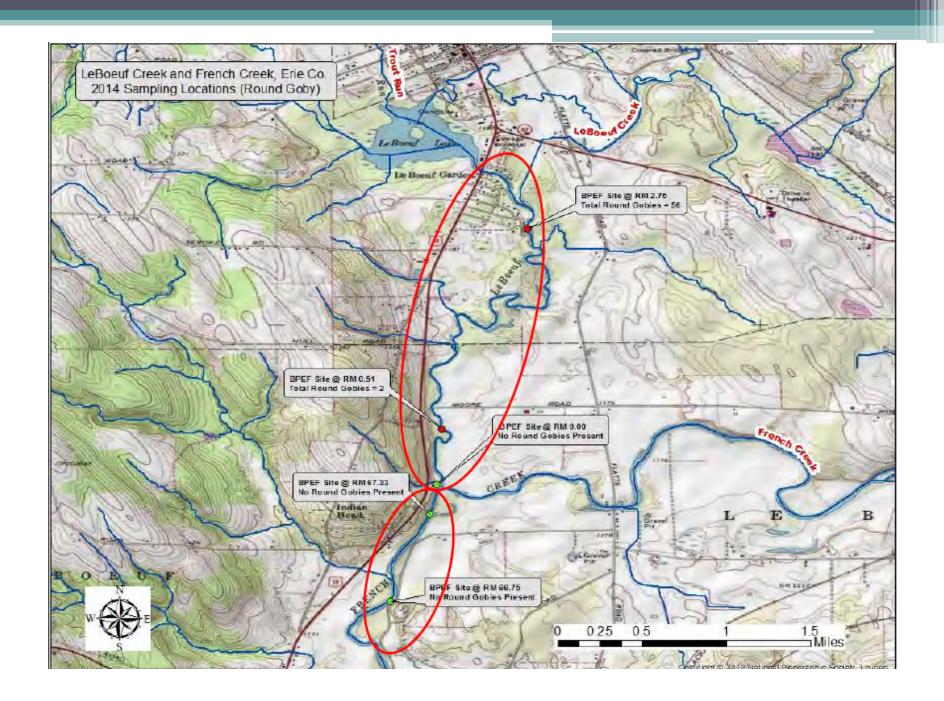
☐ completed

- Step 1: Is this a new invasion?
  - Yes: Go to Step 3
  - No: Go to Step 2
- Step 2: If a population already exists, is it increasing?
  - Yes: Go to Step 3
  - No: Low Risk
- Step 3: Is the species known to cause significant impacts?
  - Yes/Unknown: HIGH RISK
  - No: Low risk

#### Action 5: Conduct site specific assessment and evaluate response options completed



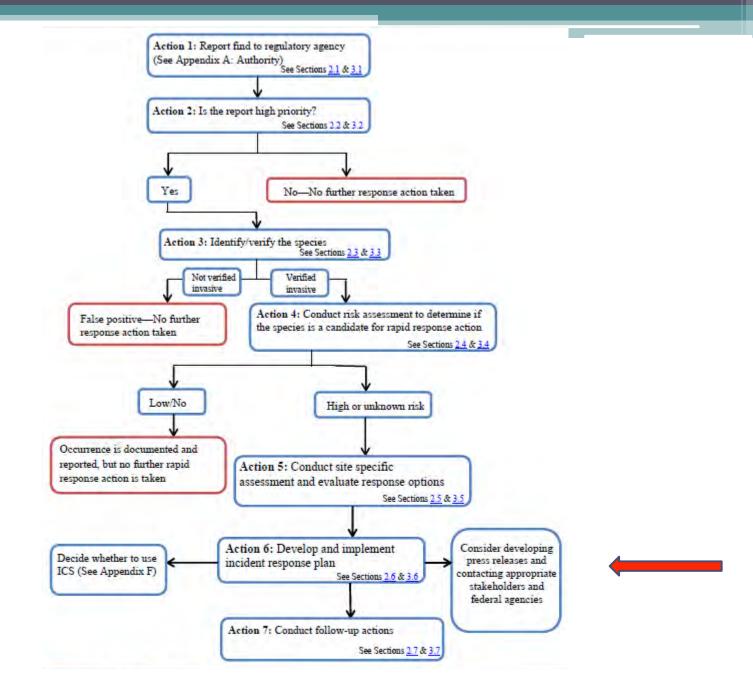
- Gather as much information as possible
  - Round goby conference calls
  - Round goby monitoring
- Identify response objectives
  - Ex: Contain, manage, or eliminate round gobies from Lake LeBoeuf
- Use response options tool to compare response options



|  | Response Option 1  | Response Option 2  | Response Option 3  | Response Option 4  |
|--|--|--|--|--|
| What resources<br>would be needed<br>to implement this<br>control strategy?<br>(if appropriate,<br>insert the<br>quantities of each) | Personnel Equipment: Power Boats Kayaks/Canoes Nets Fishing poles Electrofishing gear Waders Pesticides and applicators Transportation | Personnel Equipment: Power Boats Kayaks/Canoes Nets Fishing poles Electrofishing gear Waders Pesticides and applicators Transportation | Personnel Equipment: Power Boats Kayaks/Canoes Nets Fishing poles Electrofishing gear Waders Pesticides and applicators Transportation | Personnel Equipment: Power Boats Kayaks/Canoes Nets Fishing poles Electrofishing gear Waders Pesticides and applicators Transportation |
| List any other<br>resources that may<br>be needed to<br>address this<br>infestation  |  |  |  |  |
| Of the needed<br>resources, which<br>are readily<br>available?   |  |  |  |  |
| What is the cost estimate for this response option?  |  |  |  |  |
| Do any regulations<br>or permitting<br>restrictions apply<br>to this action?   |  |  |  |  |
| How feasible is it<br>to meet your<br>response<br>objectives using<br>this response<br>option?                                       |  |  |  |  |

#### Compare:

- Resource needed
- Resources available
- Cost
- Regulations
- Permits needed
- Is this a feasible option to achieve objectives?



### Action 6: Develop and Implement Incident Response Plan: Agency: Phone Number:

#### Action Plan Template:

- What are the planned actions?
- Who will be in charge of those actions?
- What regulations exist?
- What permits are needed and who will secure them?
- Funding
- Education and outreach

| e:  | *;  | Date:   |  |  |  |
|-----|---|---|--|--|--|
| ıcy | ey:   | Phone Number:   |  |  |  |
| ur  | urrent Situation Assessment   |   |  |  |  |
| 1.  | . Infestation Location  |   |  |  |  |
|     | City/ Town:   |   |  |  |  |
|     | County:   |   |  |  |  |
|     | Nearest Street Address:   |   |  |  |  |
|     | GPS Coordinates:  |   |  |  |  |
| 3.  | 3. Extent of Infestation  |   |  |  |  |
|     | as there more than one age class identified at the infestation site? Yes No |   |  |  |  |
|     | If yes, does the population appear to be estab                              | yes, does the population appear to be established? Yes No |  |  |  |
|     | What is the approximate size of the impacted                                | I area?   |  |  |  |
|     | Is the body of water connected to any other betc.?   Yes No                 | oody of water by in/out flows, canals, tributaries,       |  |  |  |
|     | Is the body of water used for recreational act                              | ivities? Yes No   |  |  |  |
|     | If yes, list the activities (fishing, power boati                           | ng, swimming, jet skiing, etc.):                          |  |  |  |
|     |   |   |  |  |  |
|     | Is this body of water privately or publicly ow site?                        | vned? Are there any impediments to accessing the          |  |  |  |
|     |   |   |  |  |  |
|     |   |   |  |  |  |

## Next Steps for Lake LeBoeuf Round Gobies:

- Identify and evaluate control/mitigation possibilities
- Conducted a mitigation feasibility study
  - Found it was not feasible to conduct a major mitigation effort on the creek this past fall because flows were high and stream was up
  - Wait until 2015 to focus on possible effort
  - Focus on lowering the population
- Continue to focus on outreach and education to boaters, anglers, and recreational water users to PREVENT the spread of invasive species





#### Action 7: Conduct Follow-up Actions

- Continued education and outreach
- Long term survey and monitoring plan
- Evaluation
- Restoration plan








#### Appendices

- A: Authority
- B: Legislation
- C: Protocols for reporting and collecting specimens
- D: AIS sighting report form
- E: Pathogens
- F: ICS

#### Questions?

Sarah Whitney <a href="mailto:swhitney@psu.edu">swhitney@psu.edu</a> 610-304-8753



www.paseagrant.com